Report

Main File No. Sample Name Page # 1

File # Sample Name

Sample of report with interior & exterior inspection. Address, data, and effective date are not real. Photos are blurred.

IDENTIFICATION & MARKET AREA Client Name **Bob Ross** Client Contact: in workfile Client Address: in workfile Current Owner of Record: Owner Tenant Vacant George Washington Occupancy: Zip Code: 59404 Subject Property Address: 123 Riverview Dr City: Great Falls State: MT Census Tract: Map Ref.: 24500 0019.00 County: Cascade Legal Description: TWILITE TERRACE ADDITION, S35, T21 N, R03 E, BLOCK 021, Lot 123 Coop Property Type: Condo Multifamily Other: **X** SFR PUD Fee Simple Interest Appraised: Leasehold Leased Fee Other (describe) Intended Use = private listing Market Area Name: Market Value Trend: GFAR #5 - 15th St NW to W, 49th Ave NE to N, NW Bypass to S, Old Havre Hy to E Increasing Stable Typical Market Price Range: 140.000 800.000 Predominant: 308.000 Declining Typical Market Age Range: Predominant: yrs. to yrs. yrs. 120 SALES COMPARISON APPROACH **FEATURE SUBJECT** COMPARABLE SALE # 1 COMPARABLE SALE # 2 COMPARABLE SALE # 3 Address 123 Riverview Dr 321 Riverview Dr W 123 27th Ave NE 123 26th Ave NE Great Falls, MT 59404 Great Falls, MT 59404 Great Falls, MT 59404 Great Falls, MT 59404 Proximity to Subject 0.05 miles W 0.11 miles E 0.17 miles SE Sales Price \$ 352,000 \$ 343,000 \$ 333,000 Price/Gross Living Area \$ /Sq. Ft. \$ 340.76 /Sq. Ft. \$ 372.02 /Sq. Ft. \$ 408.09 /Sq. Ft. Date of Sale 01/12/2025 02/18/2025 12/27/2024 Location Res Res Res Res Site Size 9000 sf 9583 sf 7405 sf 8760 sf Site View Res Res Res Res Design (Style) ranch ranch ranch ranch Age (yrs.) 61 59 62 64 Condition Avg Avg Avq Avq+ Above Grade Total Rooms Bedrooms Bath(s) Total Rooms | Bedrooms Bath(s) Total Rooms Bedrooms Bath(s) Total Rooms Bedrooms Bath(s) Room Count 5 3 1 5 5 3 1 1 1 Gross Living Area 944 Sq. Ft. 1.033 Sq. Ft. 922 Sq. Ft. 816 Sq. Ft. Basement 820sf Ba,Br 1033sf Ba, Br, Fm 816sf Ba,Fm 816sf Br.Ba Heating/Cooling Gas w/AC Gas w/AC Gas w/AC Gas w/AC Garage/Carport 2 car grg 2 car grg 2 car grg none Porch, Patio, Deck, etc. dk bt pt none #123047&int insp / \$5000 #123224 / none #123985 / none MRMLS# / concessions none / none 123 Riverview Dr Great Falls, MT 59404 **Overall Comparison to Subject Property X** Superior Similar ☐ Inferior ☐ Superior **Similar** Similar **X** Inferior Inferior Superior RELATIVE COMPARISON ANALYSIS #1 has superior sf, superior basement, \$5k seller paid cncns. #2 has no major differences as compared to the subject. #3 has minor superior condition (kitchen, some interior), inferior sf, and no garage. #2 was given weight due to being more similar. #1 & #3 were given supportive weight. #1 is a good indication of the upper end of the range, #3 is a good indication of the lower end of the range. The appraiser has researched the sales and listing history of the subject property for the past three years: The subject has not transferred ownership or been listed for sale during this period. The subject was listed for \$ sold on (date) listed for \$ on (date) Comments: Montana is a non-disclosure state which means that the details of private party transactions are not a matter of public record. MRMLS does not have any sales or listing records for the subject address within the past 36 months. My (Our) Opinion of Value (as defined) is \$ 343,000 , which is the effective date of this report. . as of 01/32/2025 CERTIFICATIONS AND LIMITING CONDITIONS *** Above grade room count and Gross Living Area square footage do NOT include basement rooms and square footage. If applicable, basement is listed separately in the grid above *** PURPOSE OF APPRAISAL: The purpose of this appraisal is to estimate the market value of the real property that is the subject of this report based upon a qualitative analysis. INTENDED USE: The intended use of this appraisal is to aid the client in the field noted prior on this page. (Typical uses include estate planning / admin, bankruptcy, partnership dissolution, etc.) INTENDED USER: The intended user of this appraisal report is the Client named herein. No other entity should rely on this appraisal report for any use / purpose. HIGHEST AND BEST USE: The Highest and Best Use of the subject property is also it's current use as a single family residence.

DEFINITION OF MARKET VALUE: The most probable price which a property should bring in a competitive and open market under all conditions requisite to a fair sale, the buyer and seller, each acting prudently, knowledgeably and assuming the price is not affected by undue stimulus. Implicit in this definition is the consummation of a sale as of a specified date and the passing of title from seller to buyer under conditions whereby: (1) buyer and seller are typically motivated; (2) both parties are well informed or well advised, and acting in what they consider their own best interests; (3) a reasonable time is allowed for exposure in the open market; (4) payment is made in terms of cash in U.S. dollars or in terms of financial arrangements comparable thereto; and (5) the price represents the normal consideration for the property sold unaffected by special or creative financing or sales concession granted by anyone associated with the sale.

CERTIFICATIONS AND LIMITING CONDITIONS

SCOPE OF WORK: The Scope of Work is the type and extent of research and analyses performed in an appraisal assignment that is required to produce credible assignment results, given the nature of the appraisal problem, the specific requirements of the intended user(s) and the intended use of the appraisal report. The Opinion of Value that is the conclusion of this report is credible only within the context of the Scope of Work, Effective Date, the Date of Report, the Intended User(s), the Intended Use, the stated Assumptions and Limiting Conditions, any Hypothetical Conditions and/or Extraordinary Assumptions, and the Type of Value, as defined herein. In the appraisal problem at hand, the scope of work encompasses the necessary research and analysis to produce a credible result, in accordance with the intended use, and conforms with the Uniform Standards of Professional Appraisal Practice (USPAP).

- Subject property descriptions are based on an interior and exterior personal inspection / observation of the subject property by the appraiser, supplemented with data compiled from public records, local Multiple Listing Services when applicable, commercial data sources, etc.. Full interior / exterior inspections include measuring of the subject. If present, sketch dimensions and shapes should be considered representative, not exact. Subject photos were taken by the appraiser, unless specifically noted otherwise.
- In developing the Sales Comparison Analysis, market data was collected from the above cited sources, corroborated and analyzed. Some of the most relevant comparable sales were selected, analyzed and compared to the subject property to arrive at an indication of value. There were additional sales and / or listings considered in this process that were not included in the SC grid.
- Most emphasis was placed on the Sales Comparison Approach to value, as is typical for this area. The Cost Approach is not considered necessary nor applicable due in part to the physical age of the subject and the inherent inaccuracies associated with correctly computing depreciation for this property. The Income Approach is not deemed applicable nor necessary. The subject is located in an area of mostly owner occupied homes where rental income is not a motivating factor to the typical buyer.
- The comparable data is from local MLS data source. The appraiser has not specifically viewed the comparable sales in the field as a part of this assignment. The data is collected, verified and analyzed, in accordance with the scope of work identified and the intended use of the appraisal. If comparable photos attached, they are from MLS, workfile photos, or other online source.

STATEMENT OF CONTINGENT AND LIMITING CONDITIONS: The Appraiser's Certification that appears in this report is subject to the following conditions:

- 1. The appraiser will not be responsible for matters of a legal nature that affect the subject property.
- 2. The appraiser assumes the title is good and marketable and, therefore, will not render any opinions about the title. The property is appraised on the basis of it being under legal ownership.
- 3. The appraiser will not give testimony or appear in court because he or she performed this appraisal unless specific arrangements are made (typical \$200 / hour fee with minimum 2 hour).
- 4.The appraiser assumes that there are no adverse conditions associated with the improvements or the subject site. Unless otherwise stated in this report, the appraiser has no knowledge of any hidden or apparent conditions of the property or adverse environmental conditions (including the presence of hazardous wastes, toxic substances, etc.) present in the improvements, on the site or in the immediate vicinity that would make property more or less valuable, and has assumed that there are no such conditions. The appraiser makes no guarantees or warranties, express or implied, regarding the condition of the property. The appraiser assumes that the unseen improvements are in average condition. The appraiser will not be responsible for any such conditions that do exist or for any engineering or testing that might be required to discover whether such conditions exist. Because the appraiser is not an expert in the field of environmental hazards, the appraisal report may not be considered an environmental assessment of the property.
- 5. The appraiser obtained the information, estimates, and opinions that were expressed in the appraisal report from sources considered reliable and has no reason to believe them to be other than true and correct. The appraiser does not assume responsibility for the accuracy of such items that were furnished by other parties.
- 6. The appraiser will not disclose the content of the appraisal report except as provided for in the Uniform Standards of Professional Appraisal Practice.

APPRAISER'S CERTIFICATION: I certify, to the best of my knowledge and belief:

- 1. The statements of fact contained in this report are true and correct.
- 2. The reported analyses, opinions, and conclusions are limited only by the reported assumptions and limiting conditions and are my personal, impartial, and unbiased professional analyses, opinions, and conclusions.
- 3. Unless otherwise indicated, I have no present or prospective interest in the property that is the subject of this report and no personal interest with respect to the parties involved.
- 4. I have no bias with respect to the property that is the subject of this report or the parties involved with this assignment.
- 5. My engagement in this assignment was not contingent upon developing or reporting predetermined results.
- 6. My compensation for completing this assignment is not contingent upon the development or reporting of a predetermined value or direction in value that favors the cause of the client, the amount of the value opinion, the attainment of a stipulated result, or the occurrence of a subsequent event directly related to the intended use of this appraisal.
- 7. My analyses, opinions, and conclusions were developed, and this report has been prepared, in conformity with the Uniform Standards of Professional Appraisal Practice that were in effect at the time this report was prepared.
- 8. Unless otherwise indicated, no one provided significant real property appraisal assistance to the person signing this certification.
- 9. The appraiser has knowledge and experience appraising this type property in this market area and has access to local data sources as required (public, MLS, etc).

SALE AGREEMENT - The appraiser was not provided a copy of a sale agreement and is not aware of a sale agreement pertaining to the subject at this time.

EXPOSURE TIME: Subject to exposure time of 1-3 months and limiting conditions listed on this form and / or in the addenda. Marketing time appears typical for area.

QUALITY / QUANTITY OF DATA: The quality of data available was average; quantity limited.

PRIOR SERVICES - The appraiser has completed 0 previous services / assignments on the subject within the past 3 years (36 months) immediately preceding acceptance of this assignment.

ADDRESS OF PROPERTY APPRAISED:	CLIENT:				
123 Riverview Dr	Contact: in workfile Company Name: Bob Ross				
Great Falls, MT 59404 OPINION OF VALUE OF THE SUBJECT PROPERTY: \$ 343,000 EFFECTIVE DATE OF APPRAISAL: 01/32/2025	Company Address: Bob Ross in workfile				
APPRAISER:	SUPERVISORY or CO-APPRAISER (if applicable):				
Signature:	Signature:				
Name: Nathan Church - MT Cert Res 659	Name:				
Company Name: 406value.com	Company Name:				
Company Address: 1321 Smelter Ave #211 Black Eagle, MT 59414 Date of Report/Signature: 01/32/2025	Company Address: Date of Report/Signature:				
License or Certification #: REA-RAR-LIC-659 Expiration Date of Certification or License: 03/31/2025 Inspection of Subject: Interior & Exterior Exterior Only Date of Inspection (if applicable): 01/32/2025	License or Certification #: Expiration Date of Certification or License: Inspection of Subject: Interior & Exterior Exterior Only None Date of Inspection (if applicable):				

Subject Photo Page

Client	Sample Name							
Property Address	123 Riverview Dr							
City	Great Falls	County	Cascade	State	MT	Zip Code	59404	
Client	Sample Name							



Subject Front

123 Riverview Dr Sales Price Gross Living Area 955 Total Rooms 5 Total Bedrooms 3 Total Bathrooms 1 Location Res View Res Site 9000 sf

Quality

Age 61



Subject Rear



Subject Street

Photograph Addendum

Client	Sample Name			
Property Address	123 Riverview Dr			
City	Great Falls	County Cascade	State MT	Zip Code 59404
Client	Sample Name			







alt street

back / side

front / side







garage interior

kitchen

living rm







bathrm

bedrm

bedrm2








bsmt

bsmt Form PIC12_LT - "TOTAL" appraisal software by a la mode, inc. - 1-800-ALAMODE

utility

Photograph Addendum

Client	Sample Name			
Property Address	123 Riverview Dr			
City	Great Falls	County Cascade	State MT	Zip Code 59404
Client	Sample Name			







bsmt family bsmt bedrm bsmt bathrm

Comparable Photo Page

Client	Sample Name				
Property Address	123 Riverview Dr				
City	Great Falls	County Cascade	State MT	Zip Code 59404	
Client	Sample Name				



Comparable 1

123 27th Ave NE

Prox. to Subject 0.11 miles E Sale Price 352,000



Comparable 2

321 Riverview Dr W

Prox. to Subject 0.05 miles W Sale Price 343,000



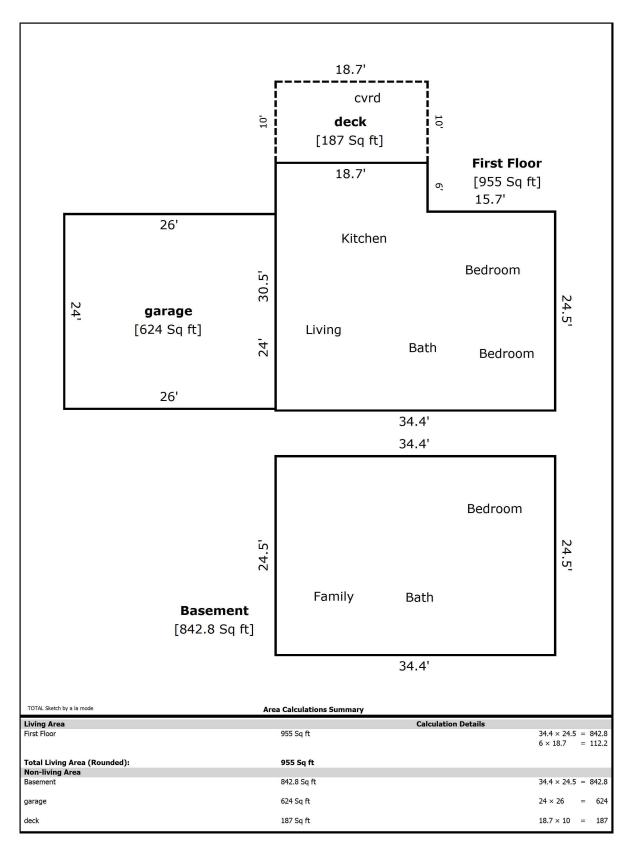
Comparable 3

123 26th Ave NE

Prox. to Subject 0.17 miles SE Sale Price 333,000

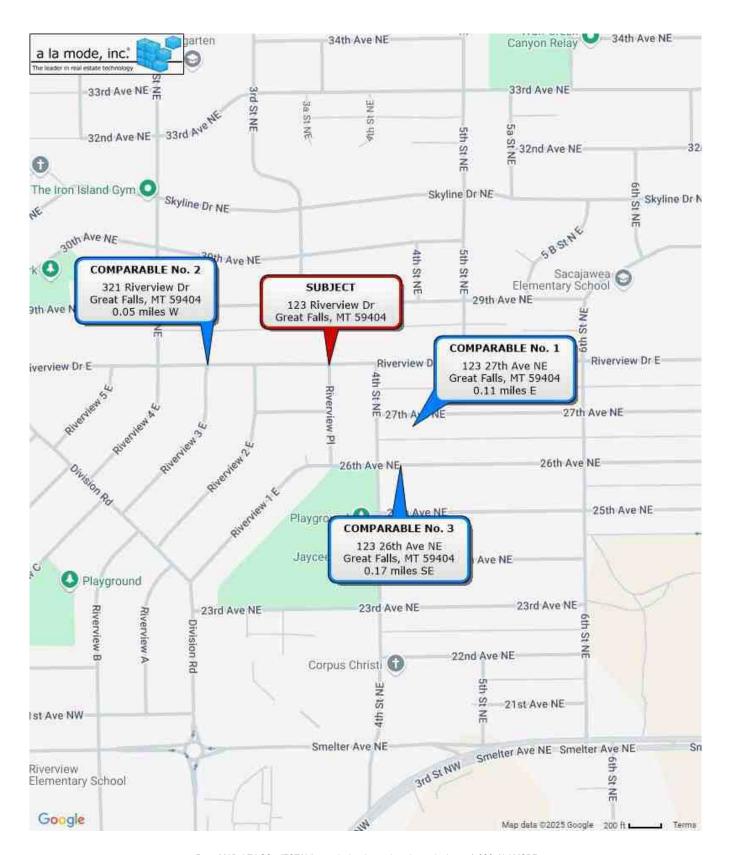
Building Sketch

Client	Sample Name							
Property Address	123 Riverview Dr							
City	Great Falls	County	Cascade	State	MT	Zip Code	59404	
Client	Sample Name							



Location Map

Client	Sample Name				
Property Address	123 Riverview Dr				
City	Great Falls	County Cascade	State MT	Zip Code 59404	
Client	Sample Name				



Form MAP_LT.LOC - "TOTAL" appraisal software by a la mode, inc. - 1-800-ALAMODE